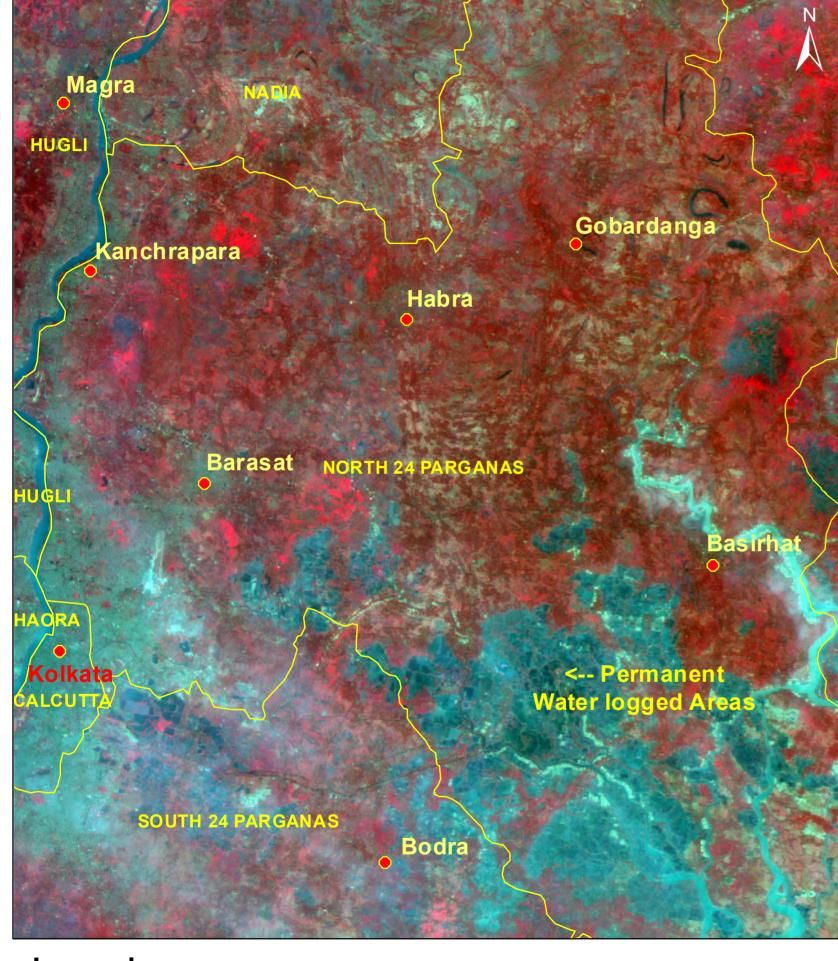

DISASTER EVENT ID: 01-CY-2020-WB MAP ID: 2020/01

Pre-Cyclone (01-Mar-2020) Image of Resourcesat-2 AWiFS

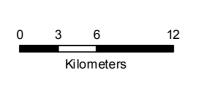
Post-Cyclone (21-May-2020) Image of RADARSAT-2 SAR





Legend



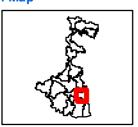




Note: When publishing this map as part of any report, source may be indicated as " NRSC (2020) - Cyclone affected areas in Part of West Bengal State (as on 21 May 2020)" dated 21.05.2020 DSC/NDEM Map no: 2020/01, NRSC/ISRO, Hyderabad

Location Map





DSC / NDEM National Remote Sensing Centre, ISRO Dept. of Space, Govt. of India Hyderabad- 500 037 E-Mail: flood@nrsc.gov.in www.nrsc.gov.in