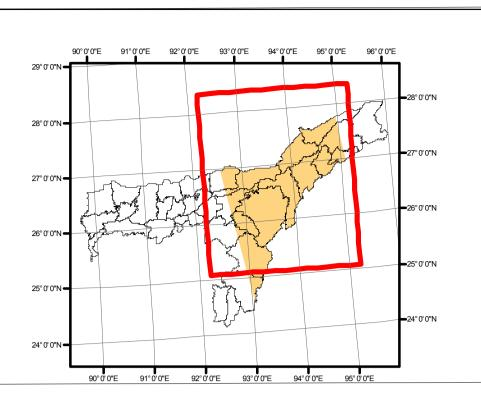
DISASTER EVENT ID: 01-FL-2022-ASSAM MAP ID: 2022/1

Date of Issue: 19.05.2022

# **Location Map**



## **About the Event**

Floods were reported in Assam due to heavy rains followed by rise in water levels of Brahmaputra & its tributaries during the third week of May, 2022. According to ASDMA, Govt. of Assam, Dima Hasao is the worst affected district in current spell followed by Nagaon, Hojai and Barak valley districts. According to Central Water Commission, River Kopili at Kampur in Nagaon district, is reported to be flowing in extreme flood situation. Many other tributaries of Brahmaputra river are flowing in severe flood situation (Source: CWC, newsmedia)

### **Satellite Observations**

This map highlights the inundation in 12 districts of Assam State as on 18 May 2022(1800 Hrs).

# Satellite data used

Pre-Flood

Satellite:ResourceSat-2

Sensor: AWiFS

Date of Pass: 02-Mar-2022

Post-Flood

Satellite: Sentinel-1A

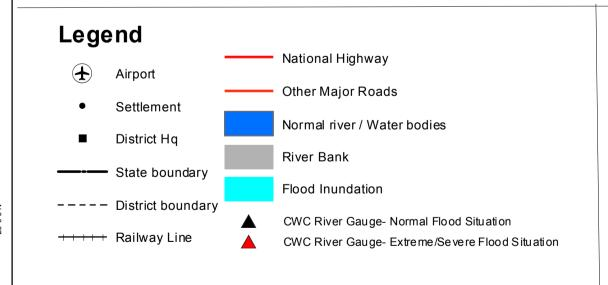
Sensor: SAR

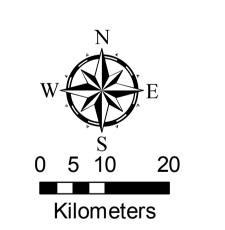
Date of pass : 18-05-2022

(1800 Hrs IST)

### Other data used

NRC Landuse/Landcover Data Background data -- Shaded Relief





This product is prepared on rapid mapping mode for immediate use and sharing amongst official agencies. This provides preliminary results.

Flood inundation may include rain water accumulation / flood water in low lying areas.

All geographic information has limitations due to the scale, resolution, date and interpretation of the original source materials.

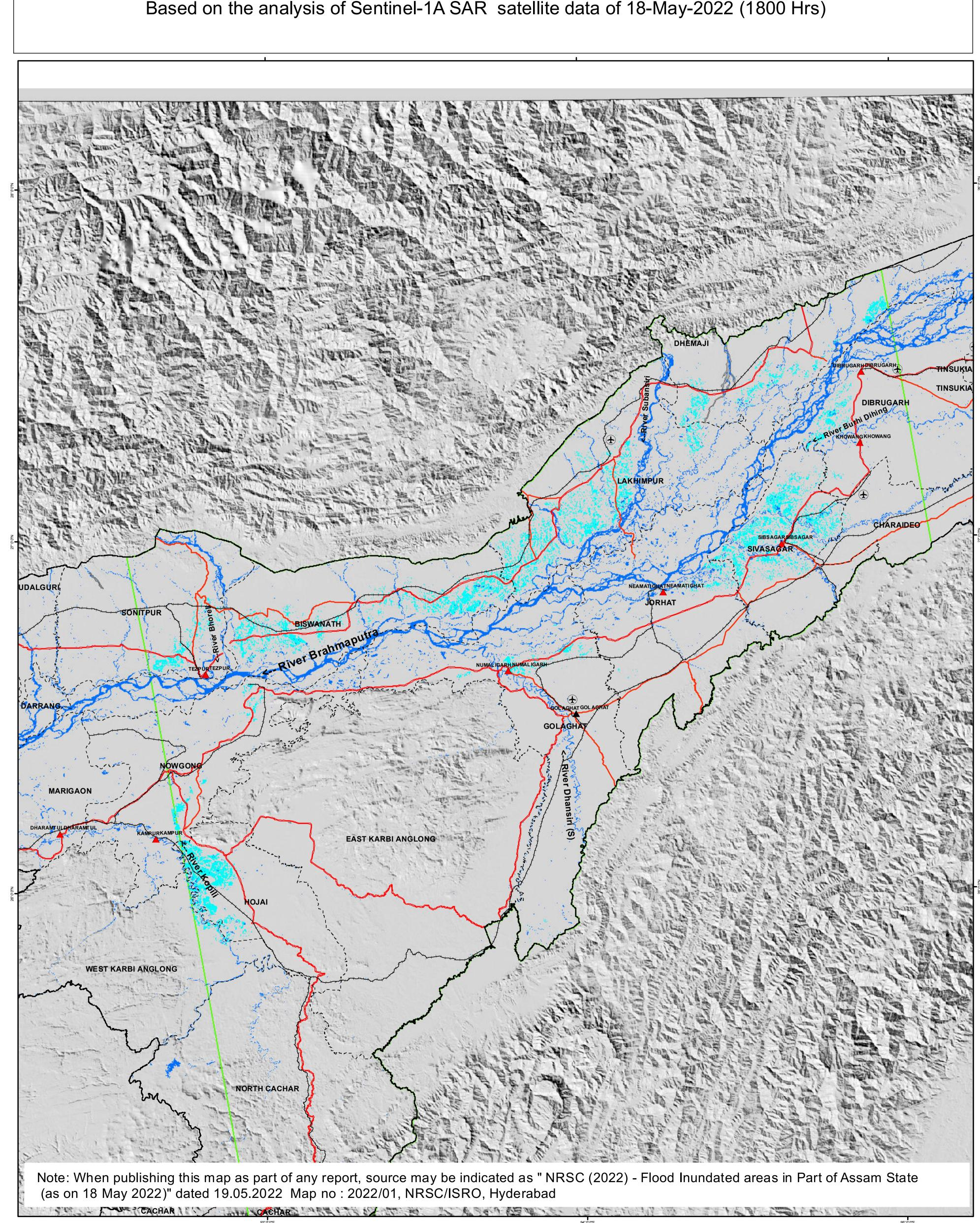
No ground verification is done.

**RRES** 

National Remote Sensing Centre, ISRO Dept. of Space, Govt. of India Hyderabad- 500 037 E-Mail: flood@nrsc.gov.in www.nrsc.gov.in







Flood Inundated Areas in Part of Assam State