

## Road damage due to Landslides in the Dima Hasao District of Assam (15-16 May 2022)

# Based on the analysis of RS2A satellite data







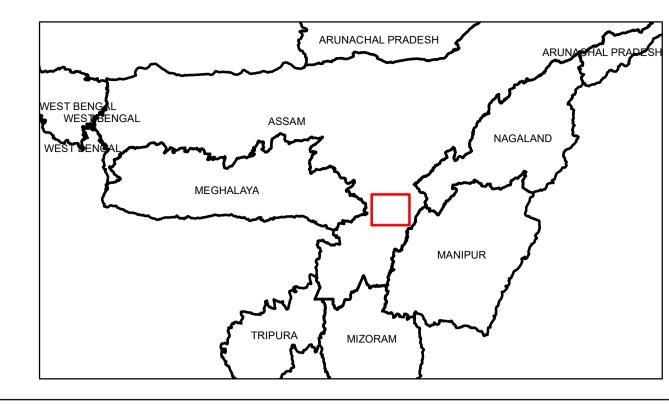
Note: When publishing this map as part of any report, source may be indicated as "Road damage due to Landslides in the Dima Hasao District of Assam (15-16 May 2022)" dated 20.05.2022 Map no : 2022/02, NRSC/ISRO, Hyderabad

#### For official use

DISASTER EVENT ID: 01-LS-2022-Assam MAP ID: 2022/02

Date of Issue :20.05.2022

## **Location Map**



#### **About the Event**

During the 15th and 16th of May 2022, the southern districts of Assam witnessed very heavy rainfall that resulted in widespread floods and a large number of landslides. Initial reports suggest that that the worst affected area is the Dima Hasao district where landslides have resulted in damage of villages and railway lines (in at least 26 locations), killing at least 3 people and leaving thousands stranded. Further, Hokai Pungchi, a village 6 km from Dima Hasao district headquarters Haflong, has been severely affected by a major landslide,

#### **Satellite Observations**

Post event satellite image from RS2A LISSIV data was analysed in affected region. Preliminary observations suggest that Lumding-Silchar highway has been damaged at several locations due to landslides.

#### Satellite data used

0.4

Pre Event: Satellite: Resourcesat-2A

Sensor : LISSIV-MX Date of Pass: 13-Ferbruary-2022 Post Event:

Satellite: Resourcesat-2A Sensor: LISSIV-MX Date of Pass: 20-May-2022

### Legend





Probable location where roads are damaged.

#### **Disclaimer**

This product is prepared on rapid mapping mode for immediate use and sharing amongst official agencies. This provides preliminary results. There could be more landslides in this area.

All geographic information has limitations due to the scale, resolution, cloud cover, date and interpretation of the original source materials.

No ground verification is done.

National Remote Sensing Centre, ISRO Dept. of Space, Govt. of India Hyderabad- 500 037 E-Mail: dsc\_landslide@nrsc.gov.in www.nrsc.gov.in

