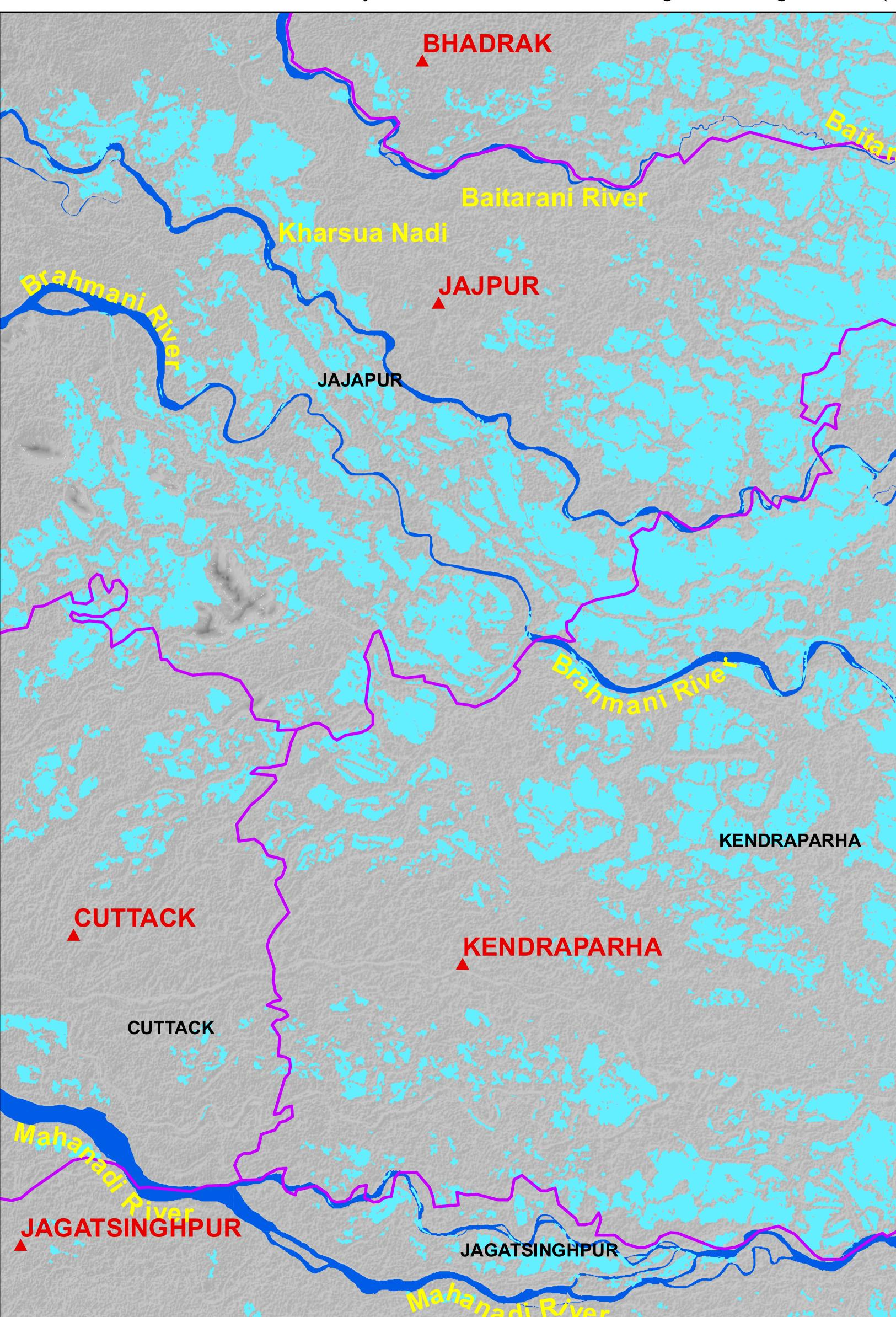
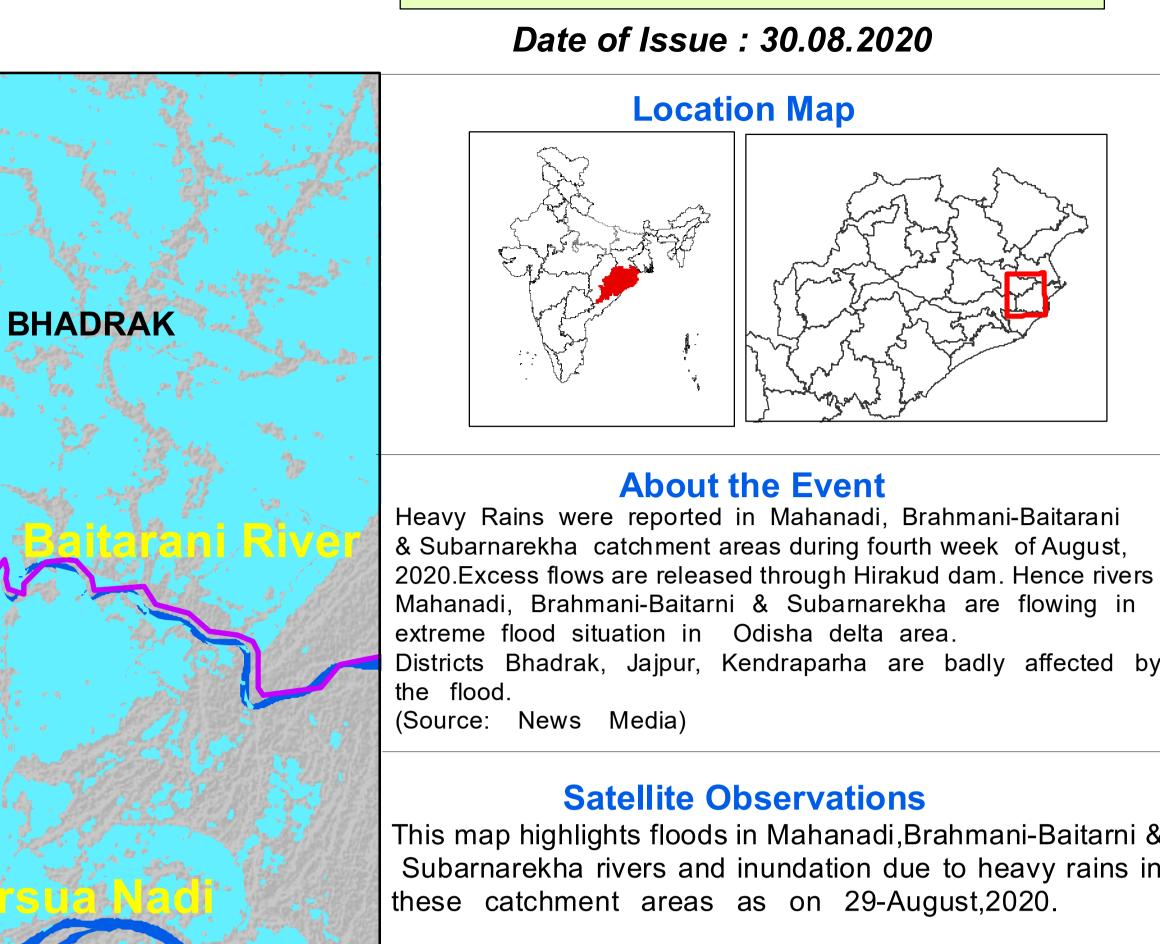
# Flood Inundation in parts of Odisha State (Kendraparha, Jajpur, Bhadrak)



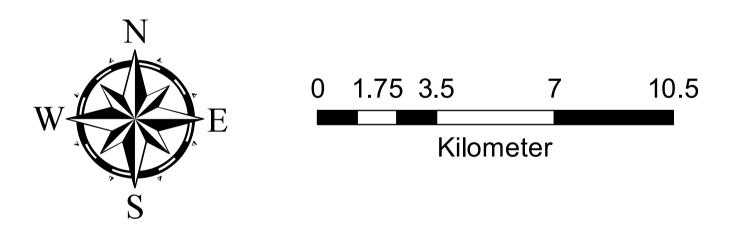
Based on the analysis of RADARSAT-2 SAR image of 29-August-2020 (1800 Hrs)

DISASTER EVENT ID: 02-FLD-2020-OD MAP ID: 2020/17



Pre Flood: Satellite: ResourceSat-2 Sensor: AWiFS Date of Pass: 15-Feb-2020 Background Image

Carto DEM-10m



This product is prepared on rapid mapping mode for immediate useand sharing amongst official agencies. This provides preliminary results.

Flood inundation may include rain water accumulation / flood water in low lying areas also.

materials.

No ground verification is done.



Ш

of

Bay

JAGATSINGHPUR



Note: When publishing this map as part of any report, source may be indicated as "NRSC (2020) - Flood Inundated areas in Kendraparha, Jajpur, Bhadrak districts (as on 29 August 2020)" Map no : 2020/06, NRSC/ISRO, Hyderabad

## Satellite data used

During Flood: RADARSAT-2-SAR 29-August-2020

All geographic information has limitations due to the scale, resolution, date and interpretation of the original source

> Districts Flood Inundation Taluka Boundary Bay of Bengal River Rapid Response & Emergency Services National Remote Sensing Centre, ISRO

Dept. of Space, Govt. of India Hyderabad- 500 037 E-Mail: flood@nrsc.gov.in www.nrsc.gov.in

nrsc