KERALA FLOODS - 2019

Heavy Incessant rains were reported in Kerala state during first week of August, 2019 inundating vast tracts of land in 7 districts. NRSC acquired Sentinel-1B and Radarasat-2 satellite data of 10th & 12th August,2019 to map & monitor the flood inundated areas. The following satellite images show pre & post flood situation in districts.

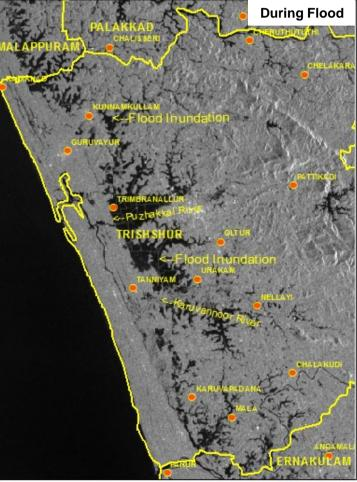


nrsc

Settlements

District Boundary

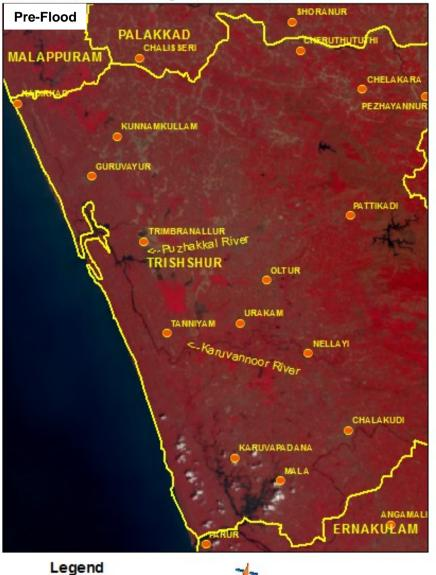
Sentinel-1B SAR Image as on Aug 10,2019





KERALA FLOODS - 2019

Resourcesat-2 AWiF S Image as on Mar 06,2018

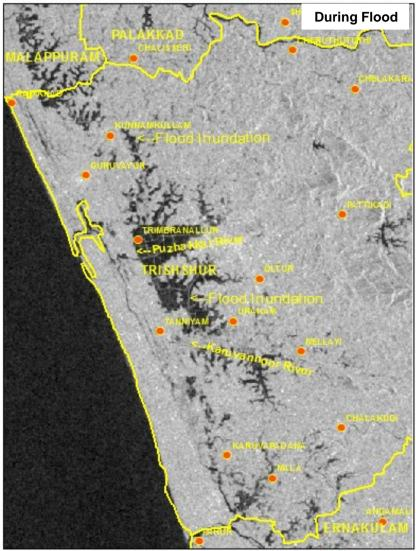


eller.


nrsc

Settlements District Boundary

RADARSAT-2 SAR Image as on Aug 12,2019



Location Map



KERALA FLOODS - 2019

