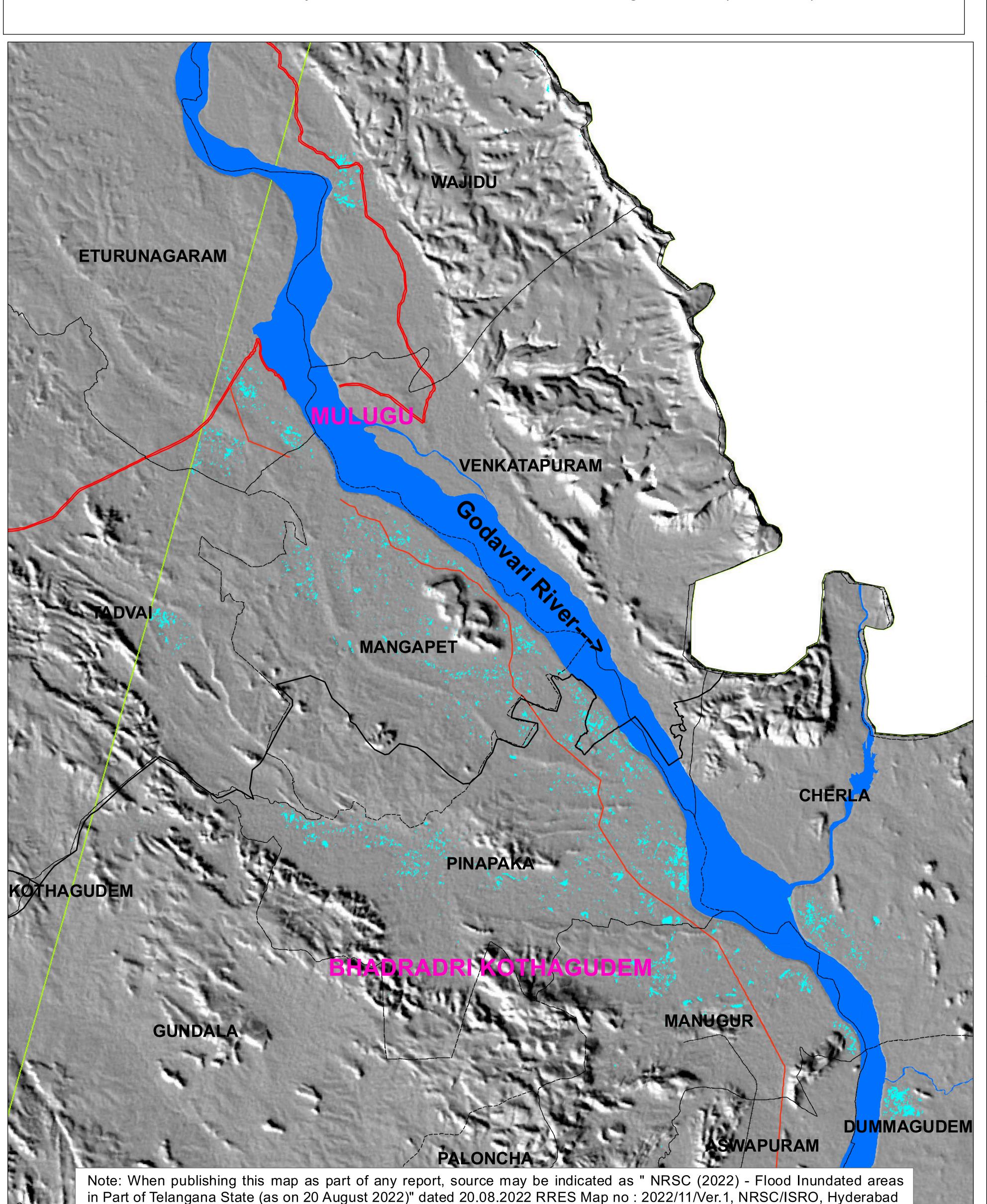
Flood Inundated areas in Part of Telangana State

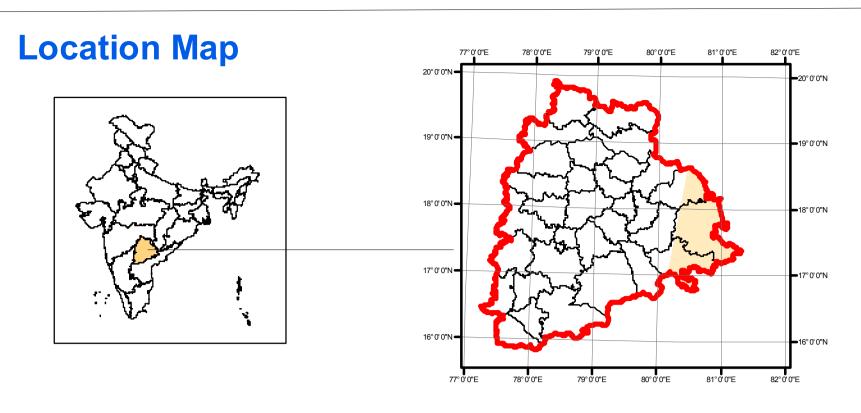
Based on the analysis of RISAT-1A SAR data of 20-August-2022 (0600 Hrs)



For official use

DISASTER EVENT ID-8: FLD-2022-TS MAP ID: 2022/11/Ver.1

Date of Issue: 20.08.2022



About the Event

Heavy rains are reported in Telangana during second week of August 2022. Many villages were submerged with seasonal streams and rivulets overflowing on the roads, hamlets, residential area. River Godavari at Perur and Bhadrachalam in Mulugu and Bhadradri districts. (Source: News Media, CWC)

Satellite Observations

This map highlights the flood inundation in 2 districts of Telangana State as on 20 August 2022.

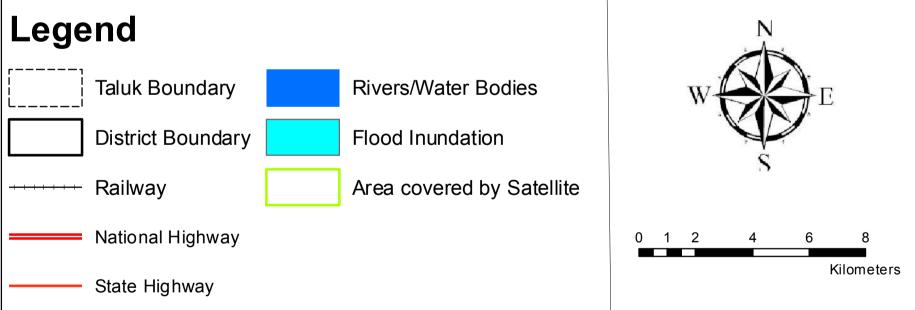
Satellite data used

Pre Flood:
Satellite: Resourcesat-2
Sensor: AWiFS
Post Flood:
Satellite: RISAT-1A
Sensor: SAR

Date of Pass: 20-Jan-2022 Date of Pass: 20-August-2022

Other data used

NRC Landuse/Landcover Data of 2018-19 Background-Shaded Relief data



This product is prepared on rapid mapping mode for immediate use and sharing amongst official agencies. This provides preliminary results.

Flood inundation may include rain water accumulation / flood water in low lying areas.

Districts with inundation less than 100 ha are not included in the statistics

All geographic information has limitations due to the scale, resolution, date and interpretation of the original source materials.

No ground verification is done.

RRES
National Remote Sensing Centre, ISRO
Dept. of Space, Govt. of India
Hyderabad- 500 037
E-Mail: flood@nrsc.gov.in
www.nrsc.gov.in



nrsc