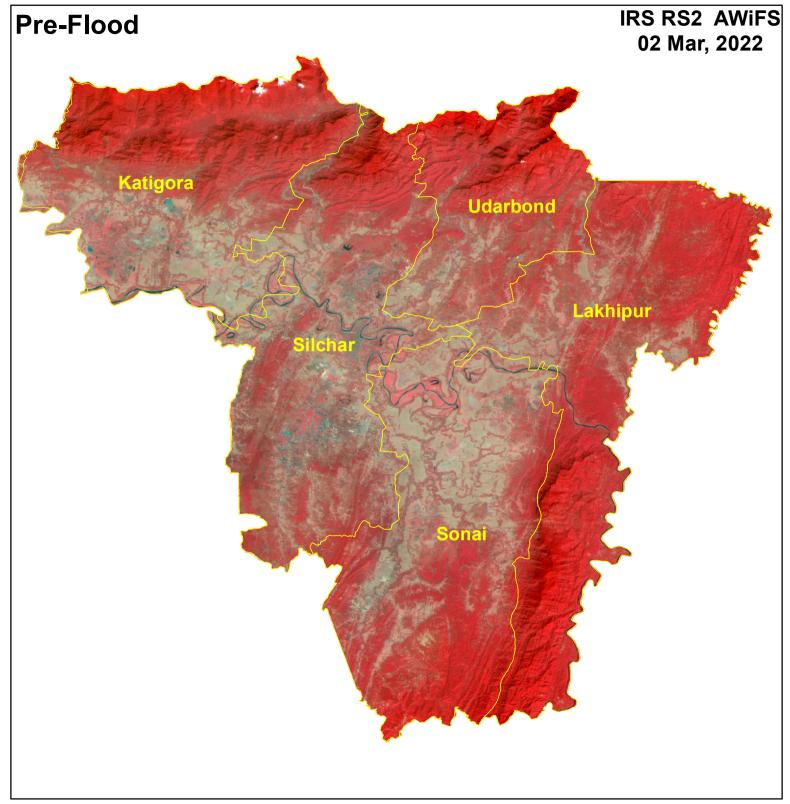
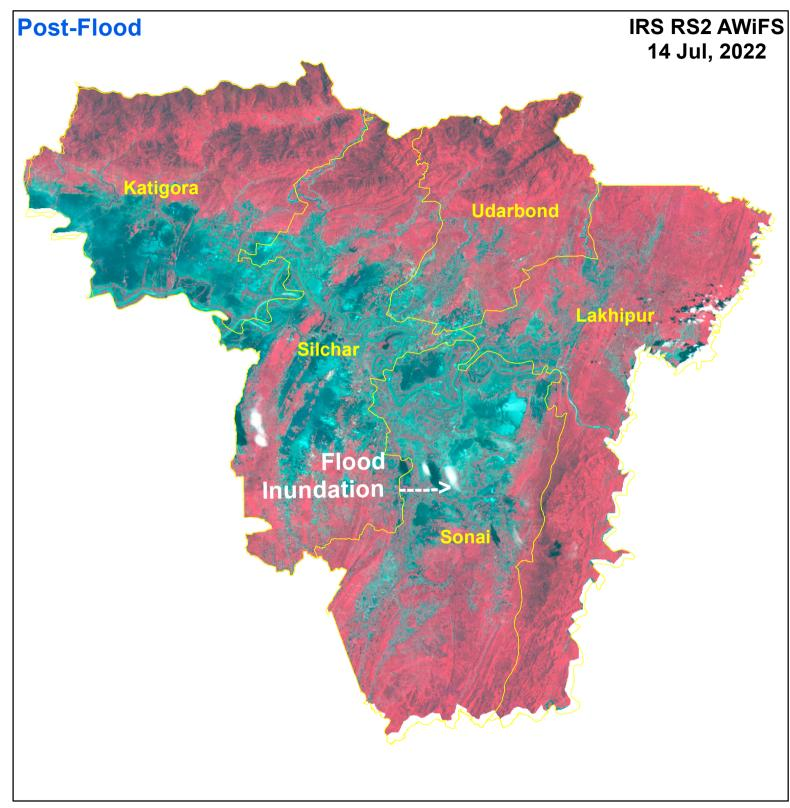
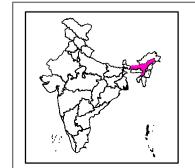
Date of Issue: 17.07.2022

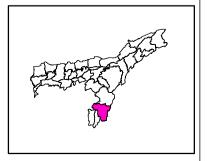
Flood Inundation in parts of Cachar Districts, Assam State





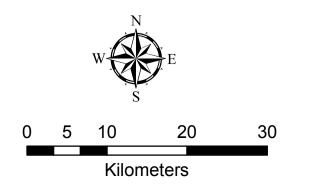
Location Map





This Map shows the overview of the flood inundated areas captured by IRS Satellites.

Taluk boundaries for the district has been overlaid





Disaster Management Support Group National Remote Sensing Centre, ISRO Dept. of Space, Govt. of India Hyderabad- 500 037 E-Mail: flood@nrsc.gov.in

www.nrsc.gov.in