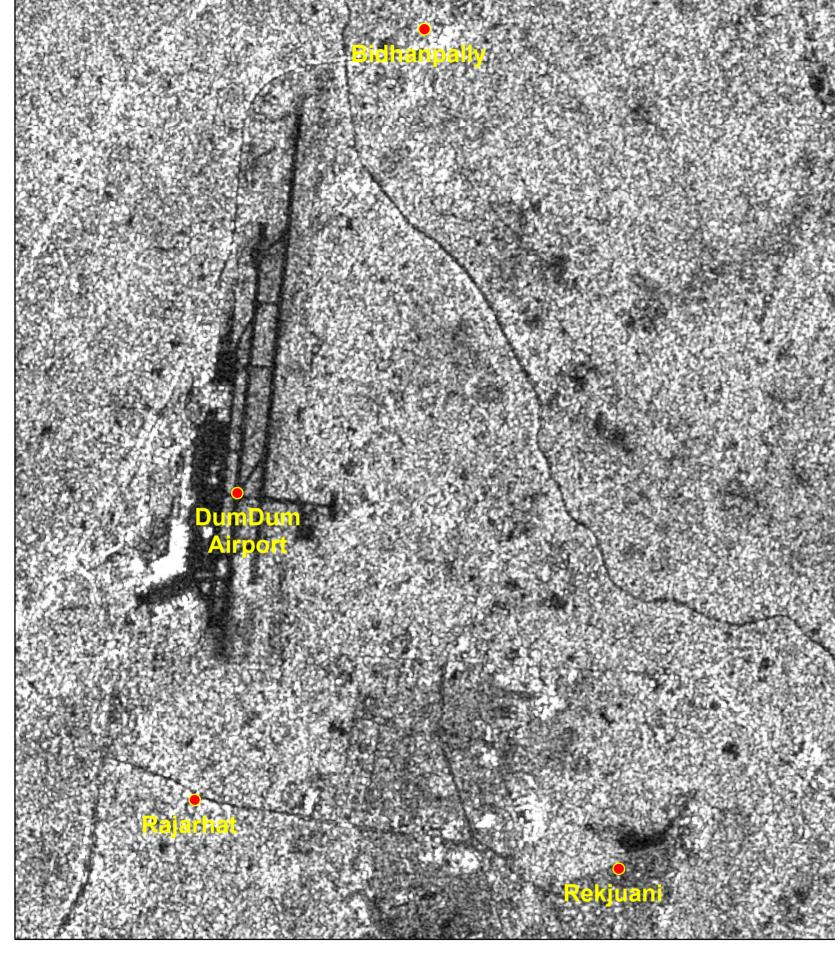

DISASTER EVENT ID: 01-CY-2020-WB MAP ID: 2020/04

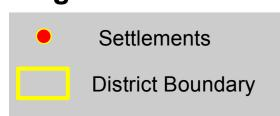
Pre-Cyclone (28-Apr-2020) Image of Sentinel 1A SAR

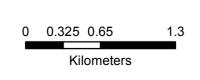
Post-Cyclone (21-May-2020) Image of ALOS 2 PALSAR





Legend





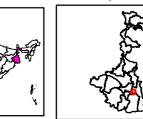






Note: When publishing this map as part of any report, source may be indicated as " NRSC (2020) - Cyclone affected areas in Part of West Bengal State (as on 21 May 2020)" dated 22.05.2020

DSC/NDEM Map no : 2020/04,
NRSC/ISRO, Hyderabad



DSC / NDEM National Remote Sensing Centre, ISRO Dept. of Space, Govt. of India Hyderabad- 500 037 E-Mail: flood@nrsc.gov.in ALOS PALSAR -2 satellite image "© JAXA (2020), distribution JAXA, all rights reserved".